Emergency Operations Center Partner Agencies

03/29/2021 - 1330 hours

Fire Weather Risk

Red Flag Warning in effect until 9:00 p.m. tonight

<u>Hazards:</u>	03/29
Fire Weather	SIGNIFICANT
Grassland Fire Danger Index	ELEVATED
Non-Thunderstorm Wind	LIMITED

Discussion

Wind	S 20—30 mph	Gusts	35—45 mph
Humidity	20-30%		

Impacts Any fires that develop will likely spread quickly

Southerly wind gusts up to 45 mph and minimum afternoon relative humidifies of 20—30% are expected across southeast Kansas, western Missouri, and portions of central Missouri. This will lead to significant fire weather conditions during the afternoon and evening.

Threat Recommendations:

Outdoor burning is highly discouraged

Emergency Management Issues:

OEM is monitoring "WxNet" (B-15) on Greene County 800 TRS as warranted

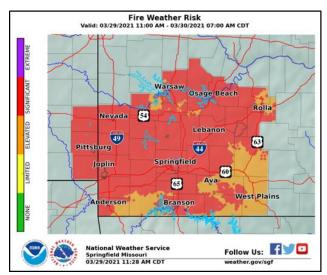
Follow OEM

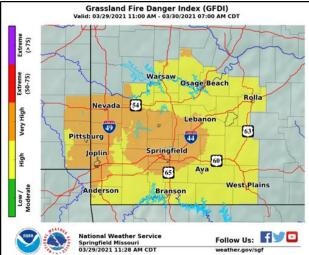
Facebook / Springfield Greene OEM Twitter @gcoem Instagram @gc_oem

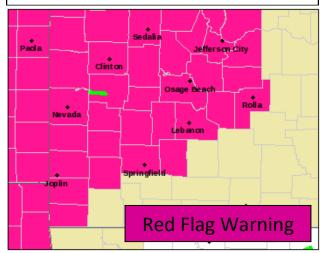
Fire Agency Information (Greene County):

Monday, March 29th, 2021 at 1600 hours

Temperature	70 F
Mixing Height	3,300 ft
Haines Index	5
Transport Wind	S 30 mph
Vent. Rate	99,000 mph-ft







Last Map Update: Mon, Mar. 29, 2021 at 1:10:26 pm CDT